

EMERGENCY CONTACT NUMBERS POLICE / FIRE / AMBULANCE

RAINBOW HOSPITAL . 5396 3301 **RAINBOW POLICE** 5395 1051 (State Emergency Services)



FIRE DANGER INFORMATION

Fire restrictions are applied across Victoria by CFA, when fire danger is high.

Typically this is over the period of November through to April. Rainbow and Hindmarsh Shire Council fall within the "Wimmera" Fire Ban District. Please note at the end of the fire seasons, usually April, a number of farmers will burn off stubble and smoke may be evident in the area.

A Total Fire Ban is declared for the district by the CFA on days when fires are likely to spread rapidly and could be difficult to control. A Total Fire Ban declaration means no fires can be lit for the declared district for that day.

For more information on Fire Danger and Total Fire Bans: www.cfa.vic.gov.au

Visitors should be aware of and prepare themselves and their vehicles for all hazards in Victoria's parks. Some parks may be closed due to weather conditions. Check www.bom.gov.au before you leave and throughout your trip. Register your trip by completing the trip intentions form on www.police.vic.gov.au

Victoria's climate is harsh; make sure you survive by being sun smart and always carry drinking water with you. Always make sure you let someone know the details of your trip.

Please be aware there may be minimal or no mobile phone coverage in some areas.

For more useful information: www.parkweb.vic.gov.au www.bom.gov.au

Activities

Be amazed and captivated by what Rainbow has to offer. There is something for everyone year round.

Rainbow Golf Club

Rainbow Golf Club is open from April to September and visitors are always welcome. Bookings are not necessary and green fees are under \$10. A practice fairway and putting scrapes are available. The warm and spacious club house has a modern kitchen and licensed bar.

Rainbow Tennis Club

Rainbow Tennis Club has four Plexipave courts situated at the Rainbow recreation reserve. During the tennis season (October - March) they host several competitions including men's and ladies' night tennis, junior tennis and coaching, and Saturday senior tennis where they enter a team in the street competition. New players and committee members are always welcome.

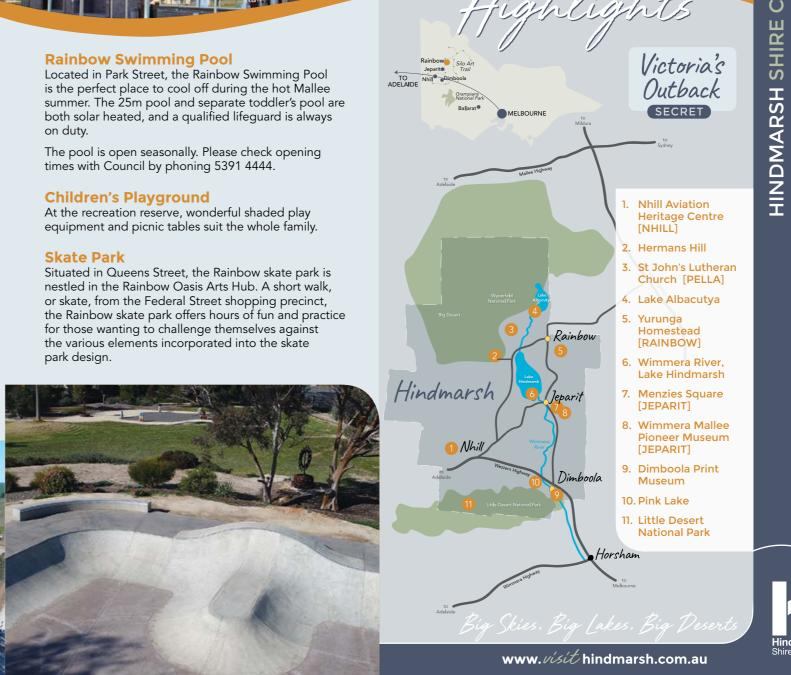
Bowls

Go for a roll at the Rainbow Bowls Club, where social rolls are held on Saturdays.

all a city of the sale of the

is the perfect place to cool off during the hot Mallee on duty.

nestled in the Rainbow Oasis Arts Hub. A short walk, for those wanting to challenge themselves against the various elements incorporated into the skate park design.





HINDMARSH SHIRE COUNCIL 92 Nelson Street, Nhill VIC 3418

Phone: (03) 5391 4444 tourism@hindmarsh.vic.gov.au



www.visithindmarsh.com.au

Hindmarsh Shire Council proudly supports Wimmera Mallee Tourism.


www.visit hindmarsh.com.au



Welcome to

ainbor

OFFICIAL VISITOR GUIDE







www.visit hindmarsh.com.au



Rainbow is a town with a big heart and a relaxed lifestyle. Located approximately 400km North West of Melbourne, the town's proximity offers superb educational. recreational. medical and aged care facilities. The unique wilderness areas nearby are ideally suited to outdoor pursuits.

Rainbow



Sit back and relax in the central garden strip of the main street. Visit the spectacular murals that have been hand painted by the citizens of Rainbow.

Dryland farming is the predominant industry in the area, and a full range of businesses contribute to the town's employment and economic stability.

Rainbow is also the perfect base to explore the beautiful Wyperfield National Park as well as nearby Lake Albacutya.

FLORA & FAUNA

Tucked between Lake Hindmarsh and Lake Albacutya, Rainbow is every nature enthusiast's dream.

Four wheel driving in the area is particularly popular amongst locals and tourists alike. Don't forget to take a drive along the Netting Fence to Herman's Hill and around Lake Hindmarsh and Lake Albacutya. There are many tracks and lots of flora and fauna to explore.

With our big skies and big deserts there are hidden gems and natural beauty around every corner.

WYPERFIELD NATIONAL PARK

Established in 1909 and declared a National Park in 1921, Wyperfield National Park is one of Victoria's largest National Parks. It is well known for its array of native flora and fauna, including kangaroos, emus, birds, spinifex, Mallee scrub, heath, and native pine, river red gum and black box trees.

The central feature of this huge park is a chain of lake beds connected by Outlet Creek, the northern extension of the Wimmera River. The lakes only fill when the Wimmera River over-supplies Lake Hindmarsh to the south of Lake Albacutya. When it rains, the semi-arid landscape is transformed by tiny desert plants that sprout from long dormant seeds, carpeting the ground with clusters of flowers.

district.

covers.





HERMAN'S HILL NATURE WALK

Herman's Hill Nature walk is located on the edge of Wyperfield National Park, between Jeparit and Rainbow. Here you can take a walk through the Mallee scrub to a hill overlooking the surrounding

The track is sandy through paperbarks. Information on plants, birds and other living things is provided in notices under well-designed lift-up aluminium

The track rises a total of 25 metres, but there are a few ups and downs along the way. At the top there is a low timber platform permitting visitors to see over most of the surrounding vegetation.

EASTERN LOOKOUT

The Easter Lookout Nature Tour begins at the eastern side of the Wanga Campground. This is an easy loop drive suitable for 2WD vehicles and travelling along 15km of grove road. Pass through the usually dry lake beds, flood plains, sand dunes, and peaceful Mallee country. Morning and evening are the best times for wildlife viewing.

With over 200 bird species, and around 520 species of native plants, Wyperfield National Park is a must see attraction.

THE BIG DESERT WILDERNESS PARK

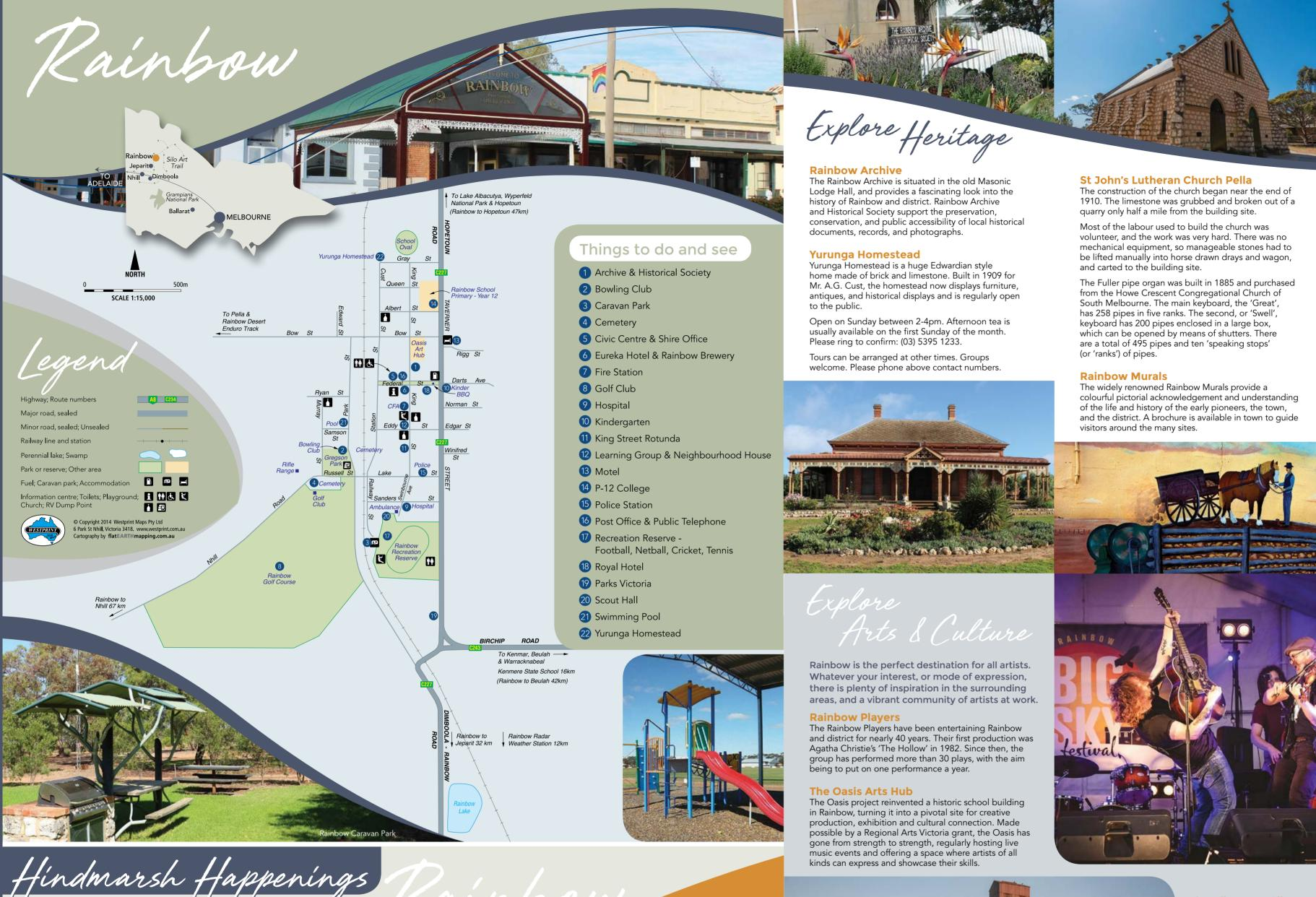
This area is home to a wide variety of birds, reptiles and mammals. It provides a challenge for the experienced hiker, offering a rare opportunity to experience a landscape largely unaffected by human activity.

Indígenous Heritage

The Watjobaluk were the original inhabitants of the land. Significant cultural heritage sites exist along Outlet Creek, Lake Abacutya and further north throughout Wyperfeld National Park. The Wimmera River, Outlet Creek, Lake Albacuyta and lakes further to the north made an important trading route for the Wotjobaluk. These areas are now Native Title.

Early History

European settlement of Rainbow began after the



PANCAKE DAY

- SHROVE TUESDAY, FEBRUARY
- **1** Hosted by Rainbow Fire Brigade

RAINBOW RISES 240

MARCH

Short Course Off-Road Race

LIONS BIGGEST BBQ APRIL

RAINBOW PLAYERS PRODUCTION

SEPTEMBER

• The Rainbow Players have been entertaining Rainbow and district for 30 years. The Players aim to produce one play each year, from murder/ mysteries and comedies to the much loved melodramas.

RAINBOW DESERT ENDURO

- SEPTEMBER
- **1** 3rd Round of CAMS
- Australian Off-Road Championships **A&P SOCIETY ANNUAL SHOW**
- OCTOBER
- A Highlight of the region's Calendar, the Rainbow Show offers a wide range of fun activities for all ages.



Kenmare State School

Kenmare State School number 3221 is situated on the Beluah-Rainbow Road, 15 kms east of Rainbow. This one teacher school was built and opened in September of 1903 with 18 pupils attending. It continued to successfully educate the local children until its closure in 1982. The school building itself is not open to the public, but worth the trip to see an authentic early regional school.

Rainbow Radar

The Rainbow Radar is located on private farmland near Rainbow, 340 kms north-west of Melbourne. It went live on 31 March 2020.

The C-band 1-degree dual polarisation Doppler radar delivers real-time weather information, including short-term rainfall forecasts, providing significant benefits to farmers.

The new radar has filled a gap in the country's weather radar network and is enabling farmers in the Wimmera Southern Mallee to make better, more time-critical farming decisions.

The Rainbow Radar is now providing the region with realtime access to critical information about approaching weather. Data available through the radar, and the accurate rainfall estimates and forecasts, helps growers to make informed choices about harvesting, tillage and the use of chemicals and fertilisers.

Accommodation

The Albacutya Silo

Only a short drive from Rainbow, this silo features a stunning contemporary artwork by Melbourne artist, Kitt Bennett. Work on the silo began in May 2021 and was completed around one month later. Drawing inspiration from the silo's owner and incorporating ties back to Rainbow and the local area, the artwork presents a fun, quirky, colourful and exciting style that attracts the interest of both young and old, and the family touring market. It presents a significant point of difference to existing Silo Art Trail artworks.

Located only a short drive from the Rainbow town centre. Offering budget priced accommodation, the owners welcome you to their motel for a friendly and relaxed stay. Phone (03) 5395 1060.

Royal Hotel

The historic Royal Hotel Rainbow offers clean and comfortable bed and breakfast style accommodation. A relaxed and friendly public bar stocking an exceptional range of boutique wines, ciders and beers. Phone (03) 5395 1477.

Eureka Hotel & Rainbow Brewery

Dinner meals seven days a week and lunch meals on the weekends. Friendly, inviting public bar with separate dining room. Open fire, air-conditioned. Accommodation. Phone 0413 611 359.

Rainbow Caravan Park

The Rainbow Caravan Park is located in a quiet rural setting in Railway Street. The park has powered and unpowered sites, three onsite vans, a free BBQ and is pet friendly. Bookings can be made over the phone. Phone: (03) 5395 1062.

